

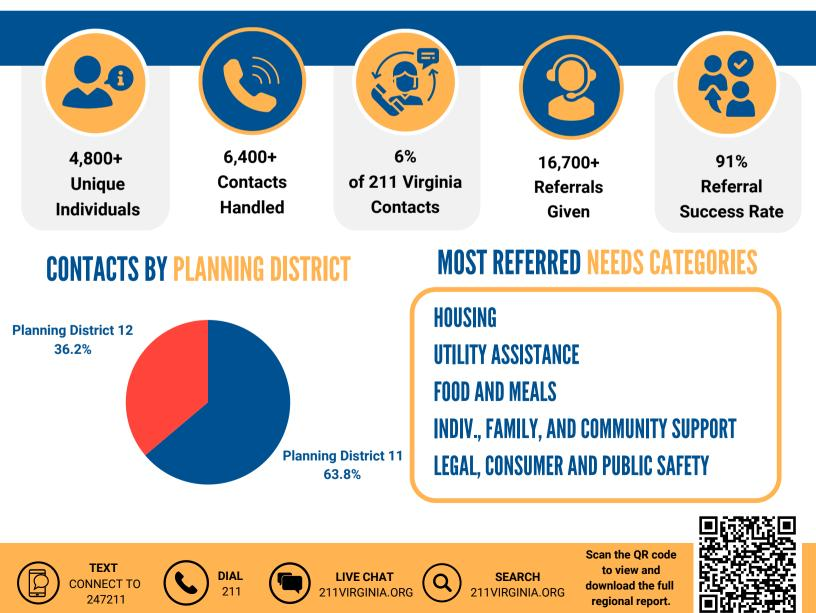
REGIONAL DATA REPORT 2023-2024 WEST CENTRAL REGION

211 Virginia's West Central Region (WCVA) includes **Planning Districts 11 and 12.**

According to the United for ALICE, the estimated population of WCVA in 2022 was **503,177, accounting for 6% of Virginia's total population.** This region is supported by over **500 agencies** listed in the 211 Virginia resource directory.



*ALICE-Asset Limited-Income Constrained-Employee.





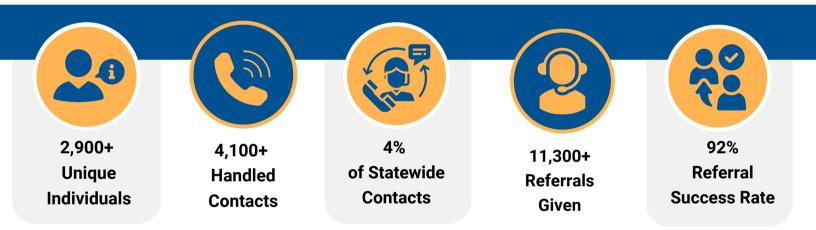
2023-2024 PLANNING DISTRICT 11 CENTRAL VIRGINIA

Planning District 11, known as the **Central Virginia Planning District,** encompasses the counties of Amherst, Appomattox, Bedford, Campbell, and the City of Lynchburg.

According to the United for ALICE, the estimated population of Planning District 11 is 263,332.



*ALICE-Asset Limited-Income Constrained-Employee.



CONTACTS BY LOCALITY

MOST REFERRED NEEDS CATEGORIES

SEARCH

211VIRGINIA.ORG

()	1,0	00	2,000			
Lynchburg City					2,514	UTILITY ASSISTANCE	6,000+
Campbell County		528				HOUSING	3,100+
Bedford County		406				FOOD AND MEALS	600+
Bearona County		400				INDIV., FAMILY, AND COMMUNITY SUPPORT	300+
Amherst County		364				LEGAL, CONSUMER & PUBLIC SAFETY	200+
Appomattox County		299					



DIAL 211



LIVE CHAT 211VIRGINIA.ORG



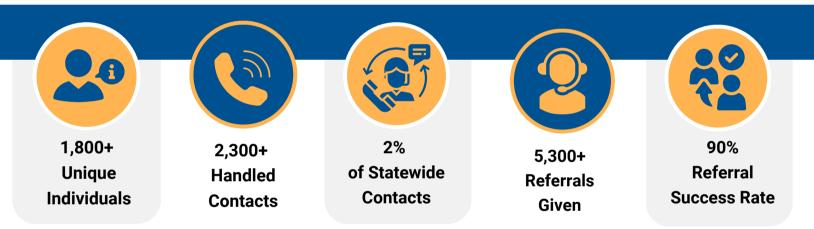
2023-2024 PLANNING DISTRICT 12 WEST PIEDMONT

Planning District 12, known as the **West Piedmont Planning District,** encompasses the counties of Franklin, Patrick, and Pittsylvania, and the cities of Danville and Martinsville.

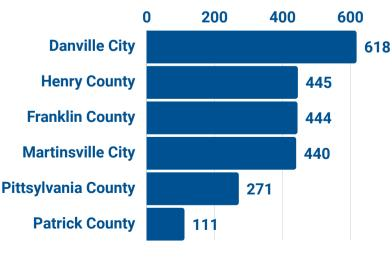
According to the United for ALICE, the estimated population of Planning District 12 is 239,845.



*ALICE-Asset Limited-Income Constrained-Employee.



CONTACTS BY LOCALITY



MOST REFERRED NEEDS CATEGORIES

HOUSING	1,800+
UTILITY ASSISTANCE	1,700+
FOOD AND MEALS	800+
INDIV., FAMILY, AND COMMUNITY SUPPORT	100+
LEGAL, CONSUMER & PUBLIC SAFETY	100+









LIVE CHAT 211VIRGINIA.ORG

